



Hauptstadtregion Berlin-Brandenburg

Thoughts about

Future Concept ODER-REGION 2030 (working title)

Horst Sauer, Luxembourg, April 2015

The Future Concept ODER-REGION will make the future of the territory visible





Hauptstadtregion Berlin-Brandenburg

Area: ODER-REGION

Inhabitants:14 Mio. (2014)

Area: 160.000 km² (2013)

GDP: 400 bn. € (2011)

Time horizon: 2030

Manageable time frame (e.g. analogue to investment plans, BBSR-population forecast)

Aim on European Level:

Regional Polish–German Contribution to EU Cohesion Policy based on TAEU 2020



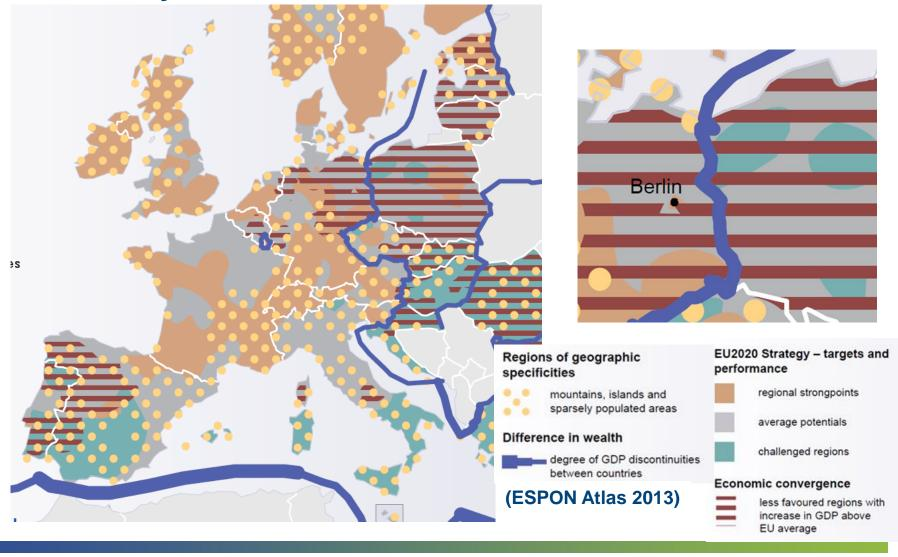
(Eurostat)

The baseline situation is still marked by discontinuities





Hauptstadtregion Berlin-Brandenburg



Plans and studies are ending at the border



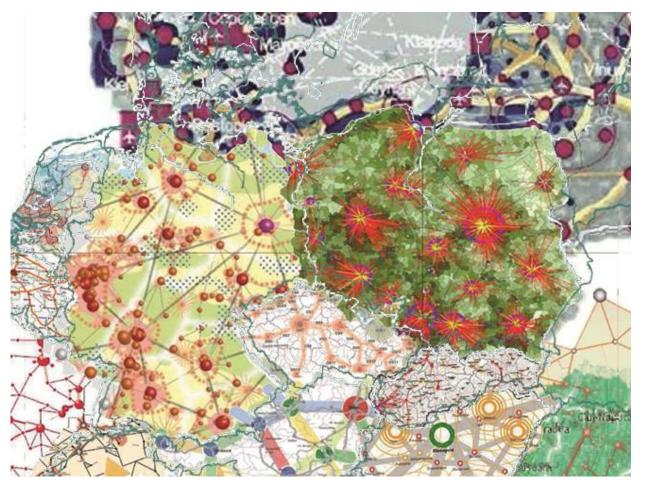


Hauptstadtregion Berlin-Brandenburg



National models of spatial development are looking more similar but are still different





Synopsis of spatial planning models in Europe

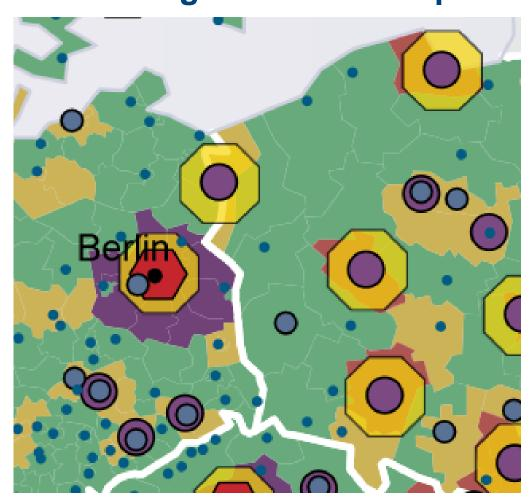
(ESPON ET 2050)

Metropolitan areas and city regions are the engines for development






Hauptstadtregion Berlin-Brandenburg



Typology of metropolitan areas



(ESPON Atlas 2014)



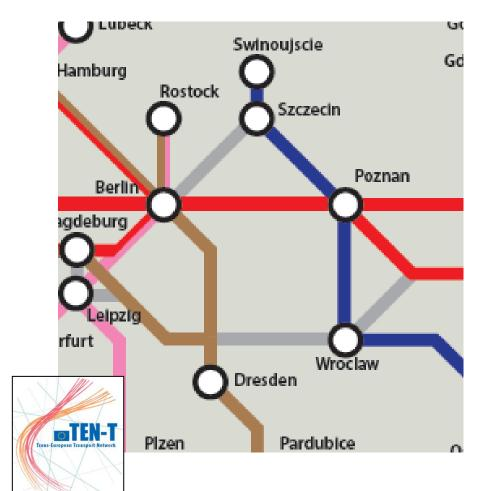


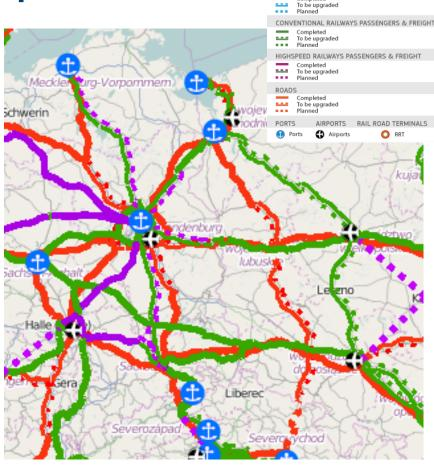
Hauptstadtregion Berlin-Brandenburg

CORE NETWORK WATERWAYS

TEN-T Core Network 2030 is promoting

a sustainable transport development





Polycentric development, linking the main nodes and regional development will be essential





Hauptstadtregion Berlin-Brandenburg

- Network of metropolitan and city regions (Berlin, Szczecin, Poznań, Wrocław, Dresden,)
- Development of axis along the main transport connections
- External and internal accessibility, sustainable transport systems



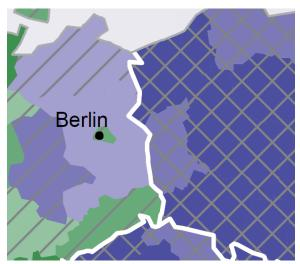
... for identity building, political marketing and cross border cohesion

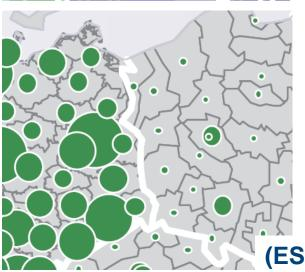





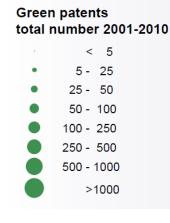
Hauptstadtregion Berlin-Brandenburg

- Natural areas (Baltic Coast, Sudeten mountains, Oder, Elbe, ...),
- Identity building, political marketing, cohesion policy,
- University network, research and development,
- Cultural heritage and cultural development,
- Usage and protection of natural resources and quality of life.









(ESPON Atlas 2014)

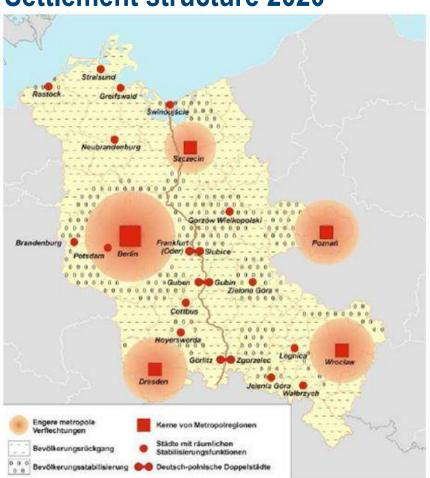
Every good idea needs its time





Hauptstadtregion Berlin-Brandenburg

Settlement structure 2020



Main traffic flows 2020



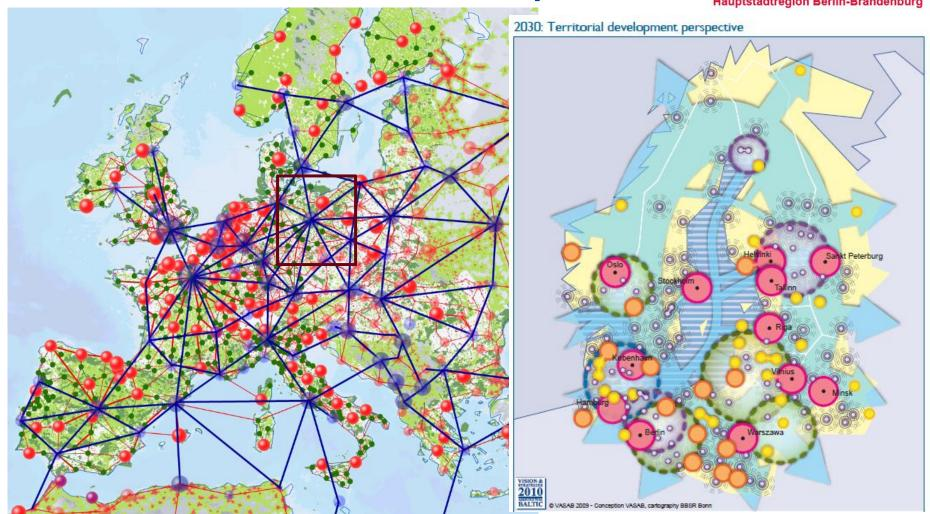
(Spatial Scenarios, HWWA 2006)

Support by European or Macro Regional Scenarios and Visions will be helpful





Hauptstadtregion Berlin-Brandenburg



ESPON Territorial Vision 2050

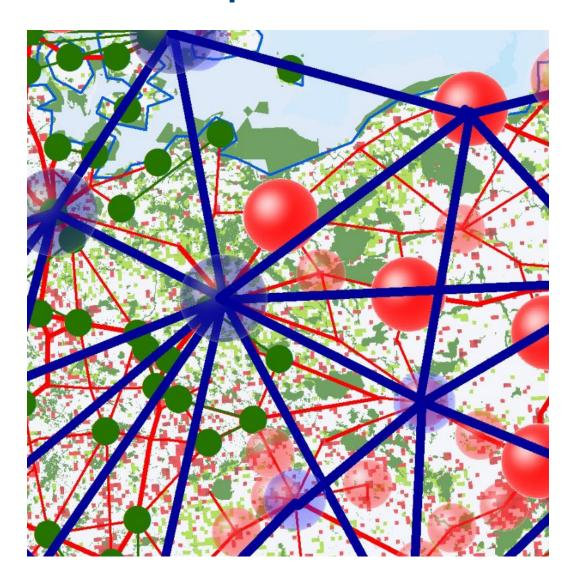
VASAB LTP 2030

Future Concept ODER - REGION 2030 ?





Hauptstadtregion Berlin-Brandenburg



Thank you for your attention!

http://gl.berlin-brandenburg.de/