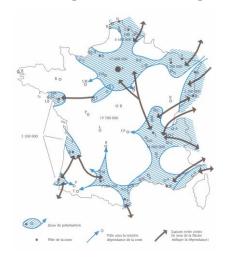
What European territory do we want?

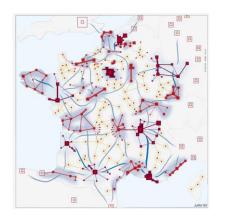
Workshop preparing a political debate on Territorial Scenarios and Visions of Europe for 2050

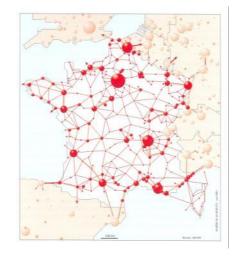
The French experience

#### Retrospective of prospective experience of DATAR













### **Objective:**

« Territoires 2040 » meets the government's will to shed a new light on the process of transformation of French territories confronted with challenges arising which planning policies must meet to build the territories of tomorrow.



### The 7 spatial systems concerned



The French urbanmetropolised system



The integrated metropolised systems



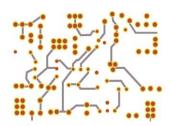
The intermediate cities and surrounding areas



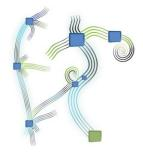
The low density areas



The residential and touristic development areas



The areas of industrial dynamics




The French gateways and the systems of territorial flows

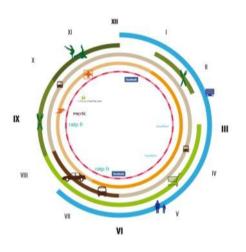
#### 3 steps in the process:

- 1. Qualification of the spatial systems selected and issue raising
- 2. Designing the possible scenarios for the evolution of the spatial systems and definition of the key challenges for their future
- 3. Identification of strategic policies and actions to be implemented to address these challenges

### **Exploring challenges**



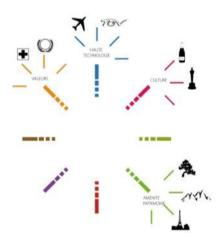
Building capacity of the territories



Strenghtening the role of social uses in spatial planning policies



Increasing the value of public goods, ecological, land, digital



The participation of the French territories in the worldwide factory


#### The magazine













The Website
<a href="https://www.cget.gouv.fr">www.cget.gouv.fr</a>
Section «Territoires 2040»

**Events** 

Travelling exhibition «France in 2040 »